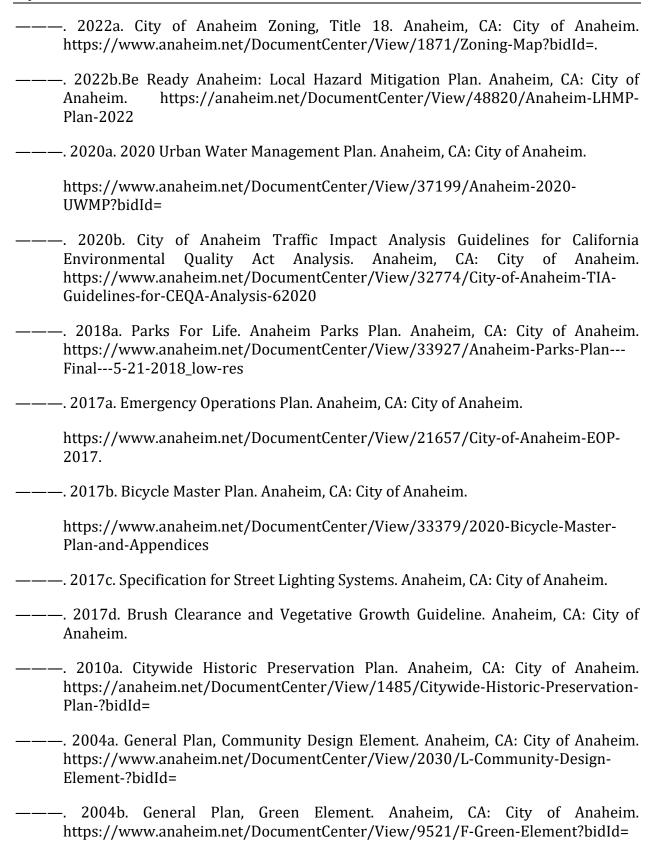
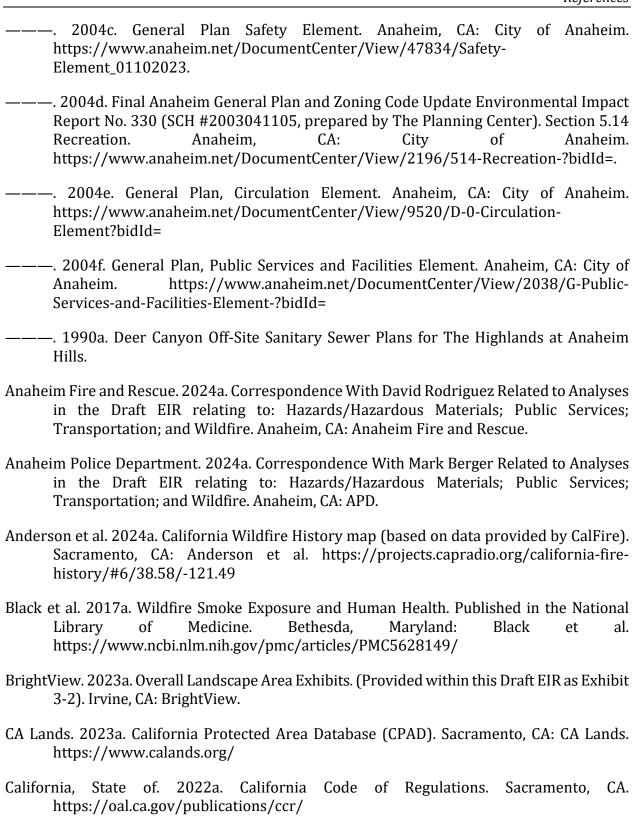
7.0 REFERENCES

Anaheim, City of. 2024. PropertyInfo (mapping application). Anaheim, CA: City of Anaheim. https://www.anaheim.net/1002/Property-Info
——. 2024a. Anaheim Municipal Code. Anaheim, CA: City of Anaheim. https://codelibrary.amlegal.com/codes/anaheim/latest/anaheim_ca/0-0-0-51668.
——. 2024b. Will Serve Letter From Anaheim Public Utilities Department for Electrical Services. Anaheim, CA: City of Anaheim.
——. 2024c. Will Serve Letter From Anaheim Public Utilities Department for Potable Water Services. Anaheim, CA: City of Anaheim.
——.2024d. Be Ready Anaheim – Know the Hazards (web mapper). Anaheim, CA: City of Anaheim. https://gis.anaheim.net/portal/apps/experiencebuilder/experience/?data_id=data Source_5-185883536ff-layer-10%3A10&id=18a98741d67f49ccb4021813182688be&page=Be-Ready-Anaheim&views=Very-High-Fire-Severity
———. 2024e. Fuel Modification Plans and Maintenance Specifications & Requirements. Anaheim, CA: City of Anaheim.
——. 2024f. 2021-2029 Draft Housing Element. Anaheim, CA: City of Anaheim. https://anaheim.net/5998/2021-2029-Draft-Housing-Element.
———. 2024g. Hills Preserve Specific Plan. Anaheim, CA: City of Anaheim.
———. 2024h. Construction and Demolition Requirement. Anaheim, CA: City of Anaheim. https://www.anaheim.net/DocumentCenter/View/50775/C-and-D-Handout-and-List-of-Facilities-080923
———. 2023c. Know Your Way. Anaheim, CA: City of Anaheim. https://www.anaheim.net/5204/Know-Your-Way
——. 2023e. Fire Station Locations. Anaheim, CA: City of Anaheim. https://www.anaheim.net/650/Station-Locations.
——. 2023f. Anaheim Police Department: Locations. Anaheim, CA: City of Anaheim. https://anaheim.net/363/Locations.
——. 2023g. Anaheim Public Library: Library Locations and Hours. Anaheim, CA: City of Anaheim. https://www.anaheim.net/903/Locations-Hours.
——. 2023h. Anaheim Public Utilities Department: About Electric Services. Anaheim, CA: City of Anaheim. https://www.anaheim.net/2104/About-Electric-Services.





Resources

https://leginfo.legislature.ca.gov/faces/codes_displayText.xhtml?lawCode=PRC&div

Code.

Sacramento.

Public

———.2022b.

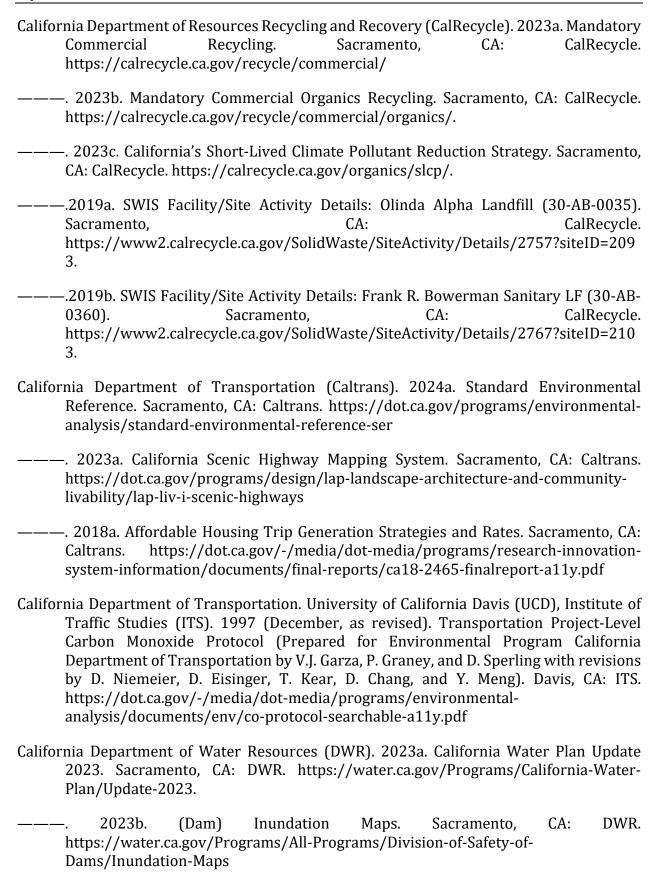
California

ision=2.&title=&part=&chapter=9.&article=6.

CA.

California Air Pollution Control Officers Association (CAPCOA). 2023. California Emission Estimator Model (CalEEMod)TM Version 2022.1.1.20, Developed by Trinity Consultants in Collaboration with SCAQMD and other California Air Districts. Sacramento, CA: CAPCOA. https://caleemod.com/ -. 2010 (August). Quantifying Greenhouse Gas Mitigation Measures: A Resource for Local Government to Assess Emission Reductions from Greenhouse Gas Mitigation Measures. Sacramento, CAPCOA. http://www.capcoa.org/wp-CA: content/uploads/2010/11/CAPCOA-Quantification-Report-9-14-Final.pdf. California Air Resources Board (CARB). 2024a. Current California GHG Emission Inventory Data. Sacramento, CA: CARB. https://ww2.arb.ca.gov/ghg-inventory-data -.2022a. California Air Resources Board 2022 Scoping Plan Documents. Sacramento, CA. https://ww2.arb.ca.gov/resources/documents/2022-scoping-plan-documents of Air Pollution Terms. Sacramento, CARB. -.2021a. Glossarv CA: http://www.arb.ca.gov/html/gloss.htm. ———. 2021b. California's Greenhouse Gas Vehicle Emission Standards under Assembly Bill 1493 of 2002 (Pavley). https://ww2.arb.ca.gov/californias-greenhouse-gas-vehicleemission-standards-under-assembly-bill-1493-2002-pavley. -.2021c. Advanced Clean https://ww2.arb.ca.gov/our-Cars Program. work/programs/advanced-clean-cars-program/about. ———. 2019a. ——. 2017. California's 2017 Climate Change Scoping Plan. Sacramento, CA: CARB. https://ww2.arb.ca.gov/our-work/programs/ab-32-climate-change-scopingplan/2017-scoping-plan-documents CARB. 2016. Ambient Air Quality Standards. Sacramento. CA: https://ww2.arb.ca.gov/sites/default/files/2020-07/aaqs2.pdf ———. 2014. First Update to the Climate Change Scoping Plan: Building on the CA: CARB. https://ww2.arb.ca.gov/our-Framework. Sacramento. work/programs/ab-32-climate-change-scoping-plan. -. 2008. AB32 Climate Change Scoping Plan. Sacramento, CA: CARB. https://ww2.arb.ca.gov/our-work/programs/ab-32-climate-change-scopingplan/2008-scoping-plan-documents

California Building Standards Commission (CBSC). 2023a. California Green Building Standards Code (Cal. Code Regs., Title 24, Part 11). Sacramento, CA: CBSC. https://up.codes/viewer/california/ca-green-code-2022 ——. 2022a. California Green Building Standards Code (Cal. Code Regs., Title 24, Part 11). http://www.bsc.ca.gov/Home/CALGreen.aspx. California Department of Conservation, California Geological Survey (CGS). 2023a. State Mining and Geology Board. Guidelines For Classification and Designation of Mineral Lands. Sacramento, CA: CGS. https://www.conservation.ca.gov/smgb/Guidelines/Documents/ClassDesig.pdf. ----. 2023b. CGS Information Waterhouse: Mineral Land Classification. Sacramento, CA: CGS. https://maps.conservation.ca.gov/cgs/informationwarehouse/index.html?map=ml ——.2023c. California Seismic Hazards Zone Mapper. Sacramento, CA: CGS. https://www.conservation.ca.gov/cgs/shma ———.2023d. Landslide CA: CGS. Inventory. Sacramento, https://maps.conservation.ca.gov/cgs/lsi/ California Department of Conservation (DOC), Farmland Mapping and Monitoring Program. Farmland California Important Finder. Sacramento. 2024a. CA: DOC. https://maps.conservation.ca.gov/DLRP/CIFF/. ——. 2024b. Naturally-Occurring Asbestos in California (website and PDF maps). Sacramento, CA: DOC. https://www.conservation.ca.gov/cgs/minerals/mineralhazards/asbestos California Department of Education. 2023a. DataQuest. Sacramento, CA: California Department of Education. https://www.cde.ca.gov/ds/ad/dataquest.asp ——. 2010a. Climate Action Team. https://calepa.ca.gov/climate-action/ California Department of Parks and Recreation. 2021a. Chino Hills State Park. Sacramento, CA: California State Parks. https://www.parks.ca.gov/?page_id=648. California Department of Public Health. 2024a. Valley Fever (website). Sacramento, CA: CDPH. https://www.cdph.ca.gov/Programs/CID/DCDC/pages/Coccidioidomycosis.aspx -. 2024b. Valley Fever in California Dashboard. Sacramento, CA: CDPH. https://www.cdph.ca.gov/Programs/CID/DCDC/Pages/ValleyFeverDashboard.aspx



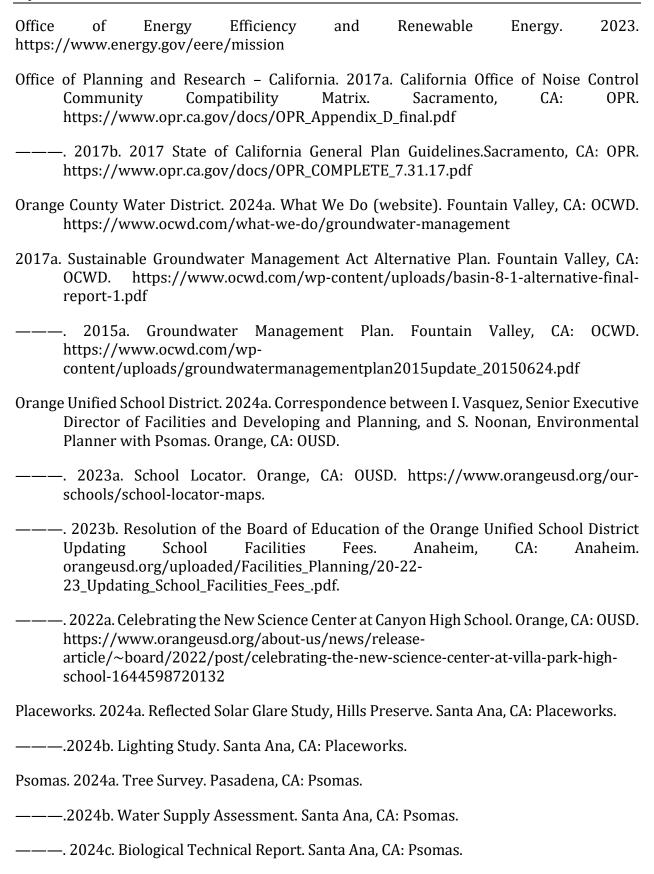
- -.2020a. California Groundwater Bulletin 118: Coastal Plain of Orange County Groundwater Basin. Sacramento, CA: DWR. https://water.ca.gov/-/media/DWR-Website/Web-Pages/Programs/Groundwater-Management/Bulletin-118/Files/2003-Basin-Descriptions/8_001_CoastalPlainofOrangeCounty.pdf -. 2019a. (June). California Water Plan Update 2018. Sacramento, CA: DWR. https://water.ca.gov/-/media/DWR-Website/Web-Pages/Programs/California-Water-Plan/Docs/Update2018/Final/California-Water-Plan-Update-2018.pdf. California Energy Commission (CEC). 2022. 2022 Building Energy Efficiency Standards. https://www.energy.ca.gov/programs-and-topics/programs/building-energyefficiency-standards/2022-building-energyefficiency#:~:text=Building%20Energy%20Efficiency%20Standards%20-%20Title%2024%202022,a%20vital%20pillar%20of%20California%E2%80%99s %20climate%20action%20plan. -. 2021a. Clean Energy and Pollution Reduction Act—SB 350. Sacramento, CA: CEC. https://www.energy.ca.gov/rules-and-regulations/energy-suppliersreporting/clean-energy-and-pollution-reduction-act-sb-350. 2021b. SB 100 Joint Agency Report. Sacramento, CA: CEC. https://www.energy.ca.gov/sb100. California Environmental Protection Agency. 2024a. Summary of Projected Climate Change California. Sacramento. CA: California EPA. **Impacts** https://climateresilience.ca.gov/overview/impacts.html CALFIRE. 2011a. Very High Fire Hazard Severity Zones in LRA as Recommended by CALFIRE for Orange County. Sacramento. CALFIRE. CA: https://ocds.ocpublicworks.com/sites/ocpwocds/files/import/data/files/8755.pdf California Geologic Energy Management Division (CalGEM). 2023a. Well Finder. Sacramento, CA: CGS. https://maps.conservation.ca.gov/doggr/wellfinder/. California Natural Resources Agency (CNRA). 2009a. 2009 California Climate Adaptation Strategy. Sacramento, CA: CNRA. https://resources.ca.gov/CNRALegacyFiles/docs/climate/Statewide Adaptation Str ategy.pdf -. 2009b. Final Statement of Reasons for Regulatory Action.
- City of Anaheim Community Services Department. 2024a. Correspondence With JJ Jimenez Related to Public Service Findings. Anaheim, CA: Anaheim Community Services Department.

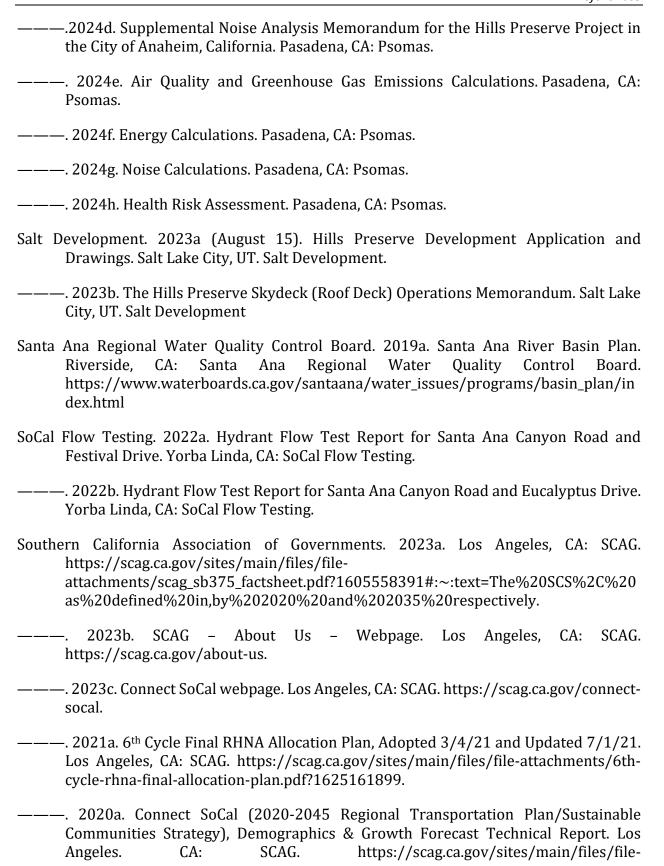
.pdf

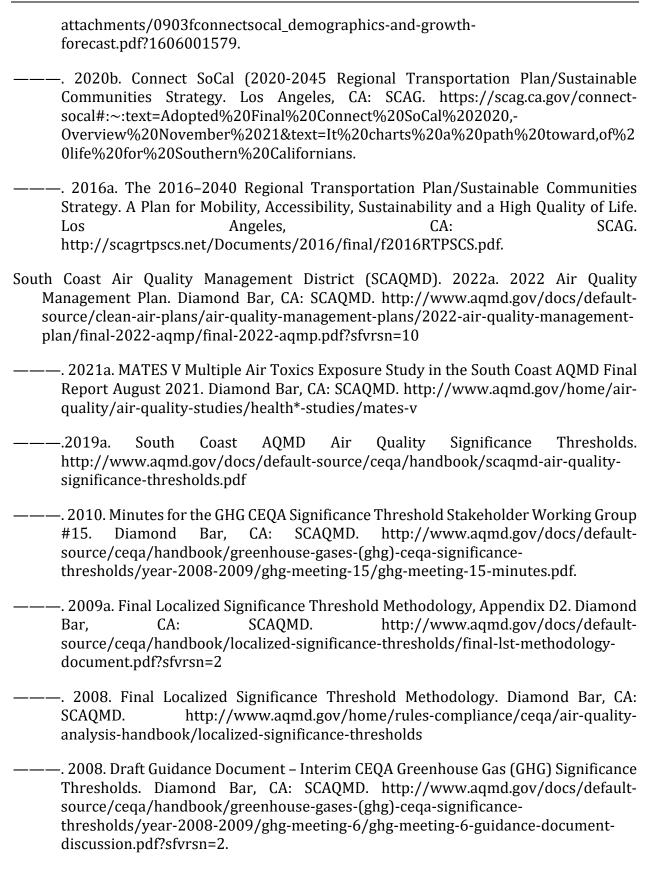
https://resources.ca.gov/CNRALegacyFiles/ceqa/docs/Final_Statement_of_Reasons

- Cochrane et al. 2012a. Estimation of wildfire size and risk changes due to fuels treatments. https://www.fs.usda.gov/rm/pubs_other/rmrs_2012_cochrane_m001.pdf
- Department of General Services, Building Standards Commission (CBSC). 2022. 2022. California Green Building Standards Code (CALGreen). Sacramento, CA: CBSC. https://codes.iccsafe.org/content/CAGBC2022P1
- Federal Emergency Management Agency. 2024a. Conditions Affecting Wildfires (webpage). Washington, DC: FEMA. https://emilms.fema.gov/IS320/WM0102030text.htm
- ——.2021a. Flood Insurance Rate Map (FIRM) Panel 06059C0168J. Washington, DC: FEMA.
- Fire Safe Planning Solutions. 2024a. Preliminary Fire Protection Plan. San Juan Capistrano, CA: Fire Safe Planning Solutions.
- GHD. 2024a. City of Anaheim Hills Preserve (SALT) Development Sewer Analysis. Sewer Analysis Model Results. Irvine, CA: GHD.
- Google Maps. 2024a. Aerial Imagery. Mountain View, CA: Google Maps.
- Group Delta. 2024a. Geotechnical Investigation Report The Hills Club and Preserve & Hills Office/Retail Park Anaheim, California. Irvine, CA: Group Delta.
- Guardian. 2022a. Two Bodies Found in Burned Vehicle in Path of Raging California Wildfire. London, England: Guardian. https://www.theguardian.com/us-news/2022/aug/01/california-wildfire-mckinney-fire-bodies-found
- Hantson, Stijn, et al. 2022a. Human-Ignited Fires Result in More Extreme Fire Behavior and Ecosystem Impacts. Published in *Nature Communications*. https://www.nature.com/articles/s41467-022-30030-2
- Harvey. 2023a. Climate Change Has Made California's Wildfires Five Times Bigger. https://www.scientificamerican.com/article/climate-change-has-made-californias-wildfires-five-times-bigger/
- Hunsaker & Associates. 2024a. Preliminary Hydrology and Hydraulic Study for Hills Preserve Anaheim Hills. Irvine, CA: Hunsacker.
- ——.2024b. County of Orange/Santa Ana Region Preliminary Water Quality Management Plan. Irvine, CA: Hunsacker
- ———. 2023a. Preliminary Earthwork Exhibits. (Provided within this Draft EIR as Exhibits 3-24 and 3-25). Irvine, CA: Hunsaker.
- ———. 2023b. Solid Waste Management Plan. (Provided within this Draft EIR as Exhibit 3-21). Irvine, CA: Hunsaker.

- International Code Council. 2021. 2021 International Building Code (IBC). Washington, DC: ICC. https://codes.iccsafe.org/content/IBC2021P1.
- Island News. 2022a. Lives List in Lahaina. Honolulu, Hawaii: Island News. https://www.kitv.com/news/lahaina/lives-lost-in-lahaina-all-of-the-people-who-perished-in-the-maui-fire/article_3b8e91ba-4122-11ee-a3f2-b73625af4d58.html
- J2Environmental LLC. 2024a. Sampling of Soils at Northern Portion of Deer Canyon Park Area. Del Mar, CA: J2Environmental.
- ———. 2023a. Phase I Environmental Site Assessment, Deer Canyon Park Project, Anaheim Hills, CA 92808. Del Mar, CA: J2Environmental.
- Johnson et al. 2013. Earth, Wind, and Fire. Wildfire Risk Perceptions. https://www.fs.usda.gov/rm/pubs_journals/2015/rmrs_2015_newman_s001.pdf
- Lane 2021a. The Impact of Wildfires on Mental Health: A Scoping Review. Basel, Switzerland: Lane. https://www.ncbi.nlm.nih.gov/pmc/articles/PMC8466569/
- LLG. 2024a. Traffic Impact Analysis. Santa Ana, CA: LLG.
- ———.2024b. Vehicle Miles Traveled (VMT) Analysis for the Hills Preserve Project, Anaheim, California. Santa Ana, CA: LLG.
- ———.2024c. Evacuation Travel Time Analysis for the Hills Preserve Project, Anaheim, California. Santa Ana, CA: LLG.
- Malhi and Marwaha, 2023a. Running Wild: The Impact of Wildfires on Mental Health. Cranbury, New Jersey: Malhi and Marwaha. https://www.psychiatrictimes.com/view/running-wild-the-impact-of-wildfires-on-mental-health
- Morrow Management. 2023a. Dry Utility Plans. San Clemente, CA: Morrow Management.
- National Aeronautics and Space Administration. 2023a. "NASA Says 2022 Fifth Warmest Year on Record, Warming Trend Continues". https://www.nasa.gov/news-release/nasa-says-2022-fifth-warmest-year-on-record-warming-trend-continues/
- NETR Online. 2024a. Historic Aerials Viewer. Tempe, Arizona: NETR Online. https://www.historicaerials.com/viewer
- Newman et al. 2013a. Land Development Patterns and Adaptive Capacity for Wildfire: Three Examples from Florida. https://academic.oup.com/jof/article/111/3/167/4599016?login=false
- OC Waste and Recycling. 2023a. Olinda Alpha Landfill (webpage). Santa Ana, CA: OC Waste and Recycling. https://oclandfills.com/landfills/olinda-landfill







- ----. 2003. Attachment to BOARD MEETING DATE: September 5, 2003, AGENDA NO. 29. White Paper on Regulatory Options for Addressing Cumulative Impacts from Air Diamond Pollution Emissions. SCAOMD. Bar. CA: http://www.aqmd.gov/home/governing-board/agendas-minutes. 1999a. General Forecast Areas & Air Monitoring Area. http://www.aqmd.gov/docs/default-source/default-document-library/map-ofmonitoring-areas.pdf ——. 1993a. CEQA Air Quality Handbook. Diamond Bar, CA: SCAQMD. State of California Department of Finance. 2023a. E-5 Population and Housing Estimates for Counties. and the State. Sacramento, https://dof.ca.gov/forecasting/demographics/estimates/e-5-population-andhousing-estimates-for-cities-counties-and-the-state-2020-2023/. -. 2023b. Estimate-E1 - Population and Housing Estimates for Cities, Counties, and the Ianuary 1. 2022 and 2023. Sacramento. CA: DOF. State https://dof.ca.gov/forecasting/demographics/estimates-e1/ -. 2023b. P-2: County Population Projections (2020-2060). Sacramento, CA: DOF. https://view.officeapps.live.com/op/view.aspx?src=https%3A%2F%2Fdof.ca.gov% 2Fwp $content \% 2 Fuploads \% 2 Fsites \% 2 F352 \% 2 F2023 \% 2 F07 \% 2 FP2 A_County_Total.xlsx \& 100 FP2 A_County_Total.xlsx \& 100 FP2 A_County_Total.xlsx & 100 F$ wdOrigin=BROWSELINK State of California Office of the Attorney General. 2022a. Best Practices for Analyzing and Mitigation Wildfire Impacts of Development Projects Under the California Environmental **Ouality** Sacramento. General. Act. CA: Attornev https://oag.ca.gov/system/files/attachments/pressdocs/Wildfire%20guidance%20final%20%283%29.pdf
- The California Housing Partnership. 2015a. Income, Location Efficiency, and VMT: Affordable Housing as a Climate Strategy. San Francisco, CA: The California Housing Partnership. https://cnt.org/sites/default/files/publications/CNT%20Working%20Paper%20re
- vised%202015-12-18.pdf
 United States Army Corps of Engineers. 2023a. Prado Dam (webpage). Los Angeles, CA: U.S.
- United States Census Bureau. 2023a. QuickFacts, Anaheim city, California. Washington, D.C.:
 U.S. Census Bureau.
 https://www.census.gov/quickfacts/fact/table/anaheimcitycalifornia/PST045222.

Army Corps of Engineers. https://resreg.spl.usace.army.mil/pages/prdo.php.

United States Department of Commerce, National Oceanic and Atmospheric Administration, Earth System Research Laboratory, Global Monitoring Laboratory (ESRL). 2022a. Trends in Atmospheric Carbon Dioxide. Boulder, CO: ESRL. https://www.esrl.noaa.gov/gmd/ccgg/trends/global.html#global_data.

- United States Environmental Protection Agency. 2021a. Notice of Reconsideration of a Previous Withdrawal of a Waiver for California's Advanced Clean Car Program (Light-Duty Vehicle Greenhouse Gas Emission Standards and Zero Emission Vehicle Requirements). Washington, DC: USEPA. https://www.epa.gov/regulations-emissions-vehicles-and-engines/notice-reconsideration-previous-withdrawal-waiver.
- ——. 2021b. Status of SIP Requirements for Designated Areas, California Areas by Pollutant. Washington, DC: USEPA. https://www3.epa.gov/airquality/urbanair/sipstatus/reports/ca_areabypoll.html
- ——. 1998a. Characterization of Building-Related Construction and Demolition Debris in the United States. Washington, DC: USEPA. https://www.epa.gov/sites/default/files/2016-03/documents/charact_bulding_related_cd.pdf.
- U.S. Environmental Protection Agency and U.S. Department of Transportation, National Highway Traffic Safety Administration (USEPA and NHTSA). 2019a. One National Program Rule on Federal Preemption of State Fuel Economy Standards. Federal Register (Volume 84, No. 188, pp. 51310-51363). Washington, D.C.: USEPA and NHTSA. https://www.govinfo.gov/content/pkg/FR-2019-09-27/pdf/2019-20672.pdf
- ——. 2012a. 2017 and Later Model Year Light-Duty Vehicle Greenhouse Gas Emissions and Corporate Average Fuel Economy Standards. Federal Register (Volume 77, No. 199, pp. 62623–63200). Washington, D.C.: USEPA and NHTSA. https://www.gpo.gov/fdsys/pkg/FR-2012-10-15/pdf/2012-21972.pdf
- Weeks and Grimmer. 1995. The Secretary of the Interior's Standards for the Treatment of Historic Properties with Guidelines for Preserving, Rehabilitating, Restoring & Reconstructing Historic Buildings. Washington, DC: Weeks and Grimmer. https://www.nps.gov/tps/standards/treatment-guidelines-2017.pdf
- Zhou et al. 2024a. Fire Ember Production From Wildland and Structural Fuels. Published by the National Fire Protection Agency (NFPA). https://www.nfpa.org/education-and-research/research/fire-protection-research-foundation/projects-and-reports/fire-ember-production-from-wildland-and-structural-fuels